









January 22, 2015

#### **Panel members:**

Abby Hart (TNC), Abby Taylor Silva (Grower Shipper Association), and Paul Robins (RCD Monterey County)





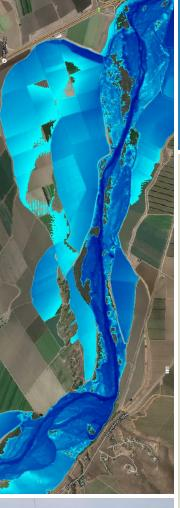




#### Context

- 100+ miles long
- 4600 square miles
- \$4.5 Billion agriculture industry in Monterey County alone: vegetables, berries, grapes...
- Sensitive species:
  - Steelhead trout
  - CA red-legged frog
  - Least Bell's vireo
  - Western snowy plover

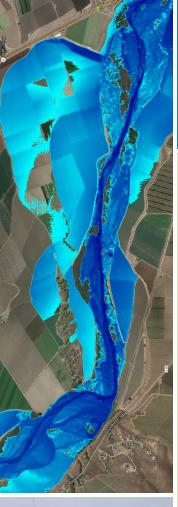




#### History of the SMP

- 1995-2008 Management for flood risk reduction in response to 1995 flood. Administered by MCWRA which held the 404 and 401 permits. Landowners obtained their own 1600 permits for maintenance activities.
- **2008** Potential impacts to threatened species and the river system halt the SMP
- **2008-2014** Stakeholders at odds over management approaches



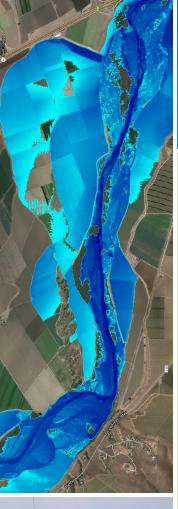


#### Interim solution - Arundo control with RCD

- 1400 acres infested by arundo mapped along the river
- Extent and density of infestation likely to increase with year-round water
- Degrades quality of habitat and worsens flood risk
- Resource agencies' goals aligned with landowners'



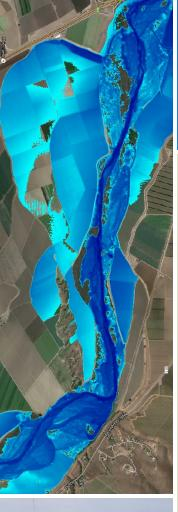




#### Arundo control with the RCD

- Top-to-bottom of watershed treatment
  - SLO County infestations under management
  - Upstream of King City treated once
- Minimize environmental impacts and focus on positive benefits of control
- Environmental permitting 2011-2014
- Pursuing funding to augment landowner efforts.
- CA Wildlife Conservation Board \$1.1 M Aug 2014





#### Ideal arundo treatment









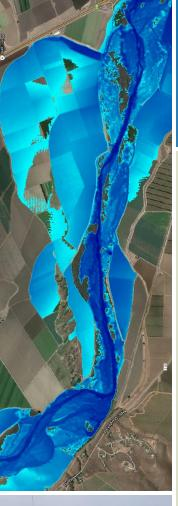




# Demonstrating a new approach to stream maintenance

- TNC began having conversations with landowners in 2013, together with GSA, Salinas River Channel Coalition, RCD, Water Resources Agency, landowners, and others
- Start back at the drawing board
  - Build the relationships
  - Develop the science
  - Jointly design a new approach that would provide multiple benefits

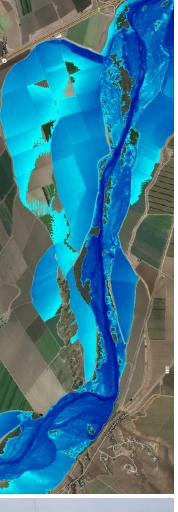




#### Science-based approach

- Altered river system
  - Reservoirs, dams, levees, Salinas Valley Water Project, etc.
- New 2-d, hydraulic model
  - Diagnose the problems
  - Better define benefits to whole system
  - Better define potential impacts to individual species (aquatic and terrestrial)



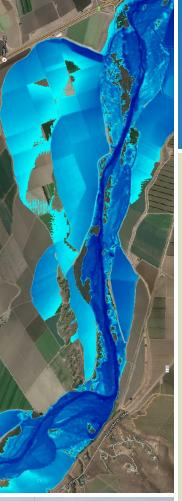


### Multi-benefit approach Stakeholder interests

- Reduce flood risk
- Improve quality and diversity of the ecological system
- Prevent erosion
- Facilitate steelhead trout migration to and from Arroyo Seco River
- Improve water quality

The starting point: Use science to show where these goals align or overlap

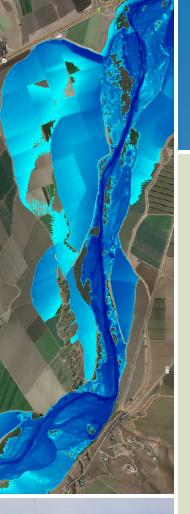




### Scientific foundation The 2D hydraulic model

- Modeled frequent flow scenarios
  - 2, 5, and 10-year return flow events
- Modeled "bookend" management scenarios to understand range of possible benefits and impacts
  - Bookend 1 Total clearing of vegetation in the river channel
  - Bookend 2 No clearing, current river conditions
- Modeled proposed scenarios based on stakeholder goals and multi-benefit approach

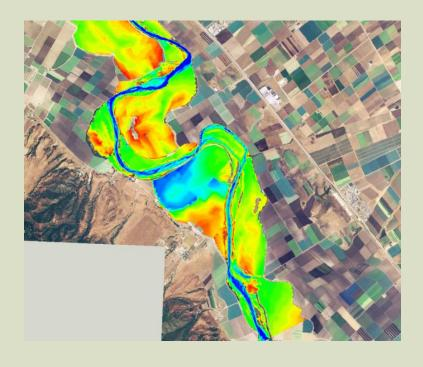




# Scientific foundation The 2D hydraulic model

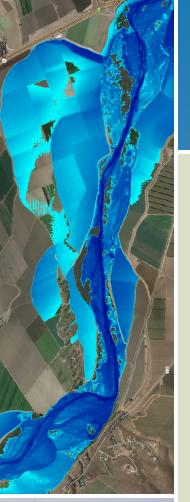


5 and 10 year return flow events





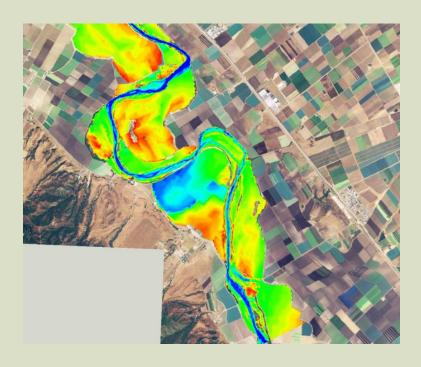
https://www.youtube.com/watch?v=2vow6b8VEq0



# Scientific foundation The 2D hydraulic model

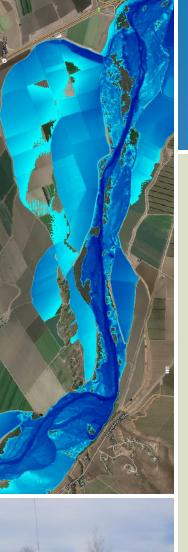


5 and 10 year return flow events



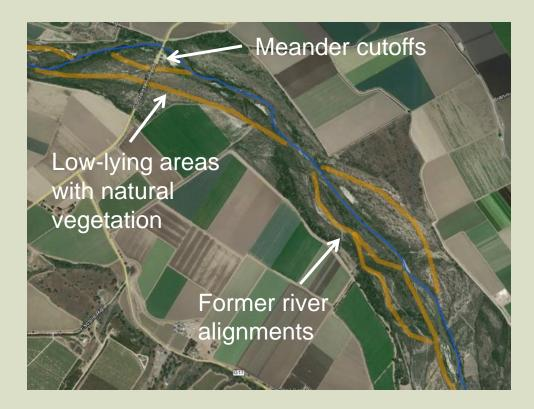


https://www.youtube.com/watch?v=2vow6b8VEq0



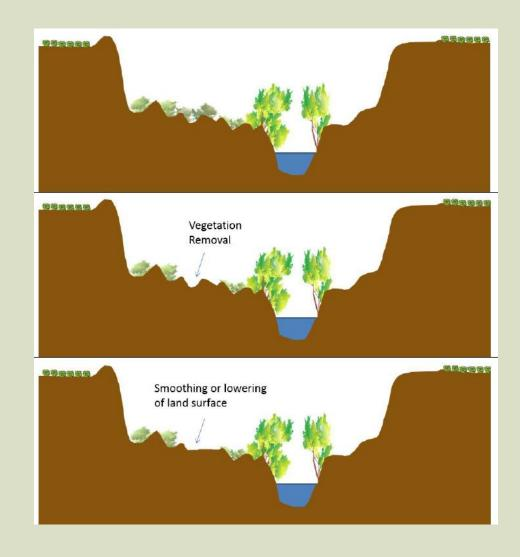
### Scientific foundation Designing the secondary channels

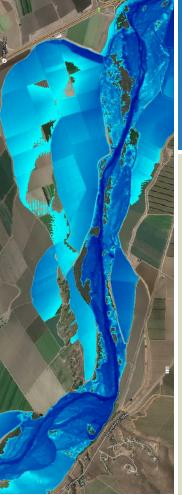
- Mimic the natural braiding of a sand-based system
- Rebuild some of the historical structure and function of the river



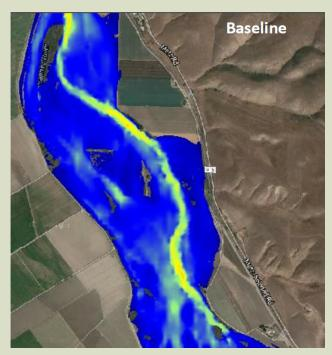


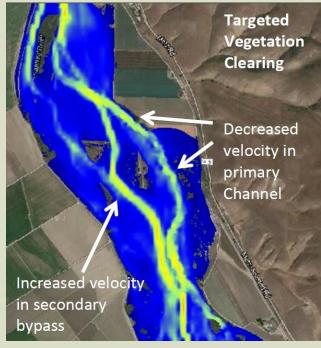
## Scientific foundation Designing the secondary channels



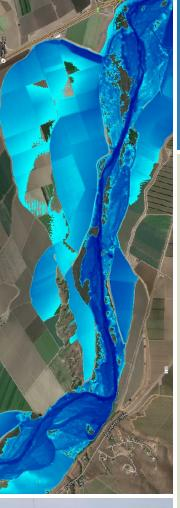


# Scientific foundation Visualizing the benefits





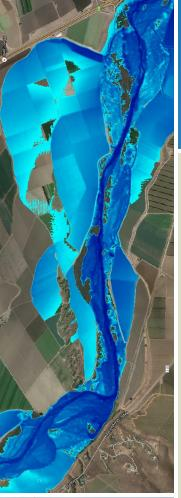




## Demonstrating the approach Building on partnerships

- Conduct site visits and meet regularly with project stakeholders
- Engage landowners at every step
  - Technical and Design Committees
  - Permitting Committee
- Iterative, collaborative approach






#### Demonstrating the approach Phase I – Chualar and Gonzales RMUs

- Spring 2014 Submit permit application for demonstration project along 11 miles of the river in Chualar and Gonzales River Management Units (RMU)
- Fall 2014 Work begins at the demonstration site
- Fall 2015 Second year of work begins

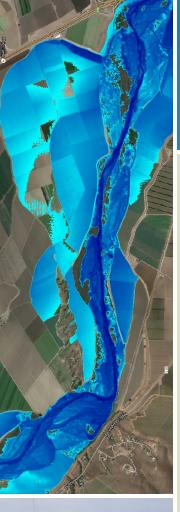




### Expanding the approach Phase II – Hwy 1 to San Ardo

- Revised the model to assess flows across a much larger portion of the river
- Defined RMUs for the rest of the program area
- Worked with landowners to design maintenance areas through Technical & Design Committee
- Permitting Committee prepared materials for the permitting agencies, hosted a field visit and reviewed permit application





# Expanding the approach Next Steps

- Ongoing engagement with permitting committees
- Prepare for work to begin in the fall of 2016





#### Thank you!









#### Contact info:

- Abby Hart (abigail.hart@tnc.org)
- Abby Taylor-Silva (abby@growershipper.com)
- Paul Robins (paul.robins@rcdmonterey.org)
- Shaunna Juarez (juarezsl@co.monterey.ca.us)

